



541 Cars per 1,000 population in Dubai







444 Cars per 1,000 population in New York

Cars per 1,000 population in London ABOUT US

Media 24/7 offers the best suited media to advertise your brands and reach its target demographics by pinpointing the media that will bring the highest returns and brand recall. We know that every company is different and has its different needs. We will help you achieve the competitive edge that will keep you up with today's ever-changing consumer trends and behavior.

We offer world class solutions through state-of-the-art procedures to capture the attention of the desired target market.

Our focus is firmly on YOU, the Client. No shareholders, no politics, no games unlike other outdoor advertising agencies, and its directly runs by the owners.

The creative thinking with a can-do attitude makes us a leader in large format digital printing. Our Uni-poles and Hoardings are strategically located on prime UAE locations with wind resistant and wind abrasion preventive. Catered especially for the UAE, high temperatures and ultra violet rays.


Keep it all together with the highest quality and craftsmanship of materials and get your message delivered by Media 24/7.

Cars per 1,000 population in Singapore



HOARDINGS





TRADE CENTER HOARDING #1

near Dubai Frame & Trade Center Roundabout, Sheikh Zayed Road



TYPE Frontlit Hoarding

MEDIA SIZE 70 meters x 17 meters

TRAFFIC COUNT 500,000 – 550,000 per day

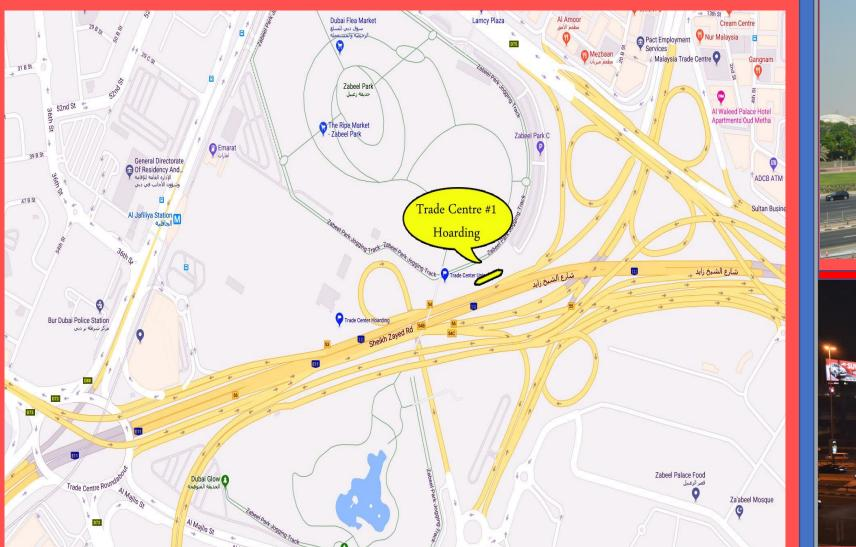
LOCATION Sheikh Zayed Road


LANDMARK

Along Sheikh Zayed Road near Zabeel Park, Etisalat Headquarters, World Trade Center

TRADE CENTER HOARDING #1 Location Map & Other Photos









TRADE CENTER HOARDING #2

near Zabeel Park & Trade Center Roundabout, Sheikh Zayed Road



TYPE Frontlit Hoarding

MEDIA SIZE 50 meters x 14 meters

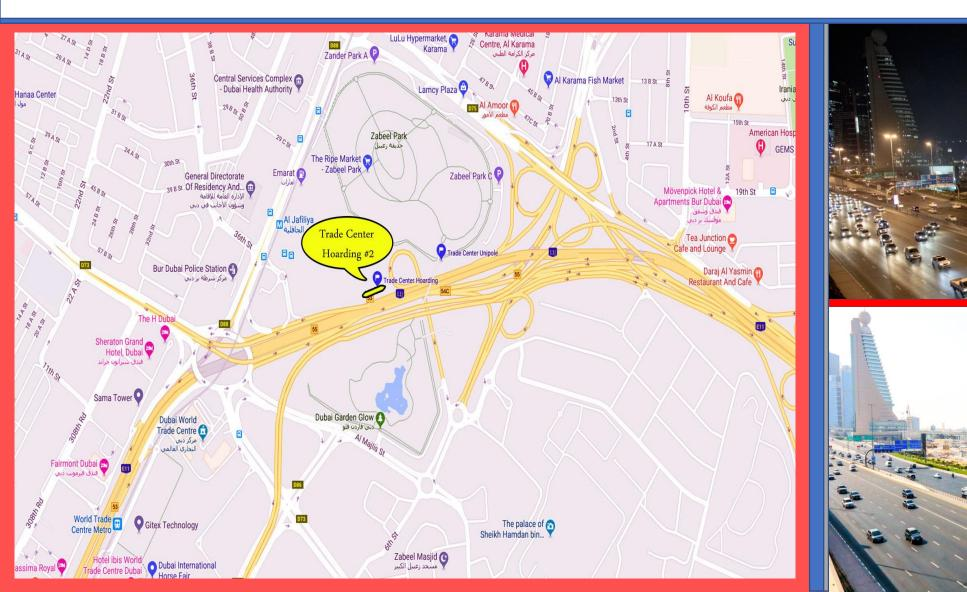
<u>TRAFFIC COUNT</u> 500,000 – 550,000 per day

LOCATION Sheikh Zayed Road

LANDMARK Along Sheikh Zayed Road near Trade Centre Roundabout, Al Jafiliya Metro Station, Zabeel Park, The Frame, and Dubai Immigration Department

TRADE CENTER HOARDING #2 Location Map & Other Photos







TRADE CENTER HOARDING #3

near Zabeel Park & Trade Center Roundabout, Sheikh Zayed Road



TYPE Frontlit Hoarding

MEDIA SIZE 50 meters x 14 meters

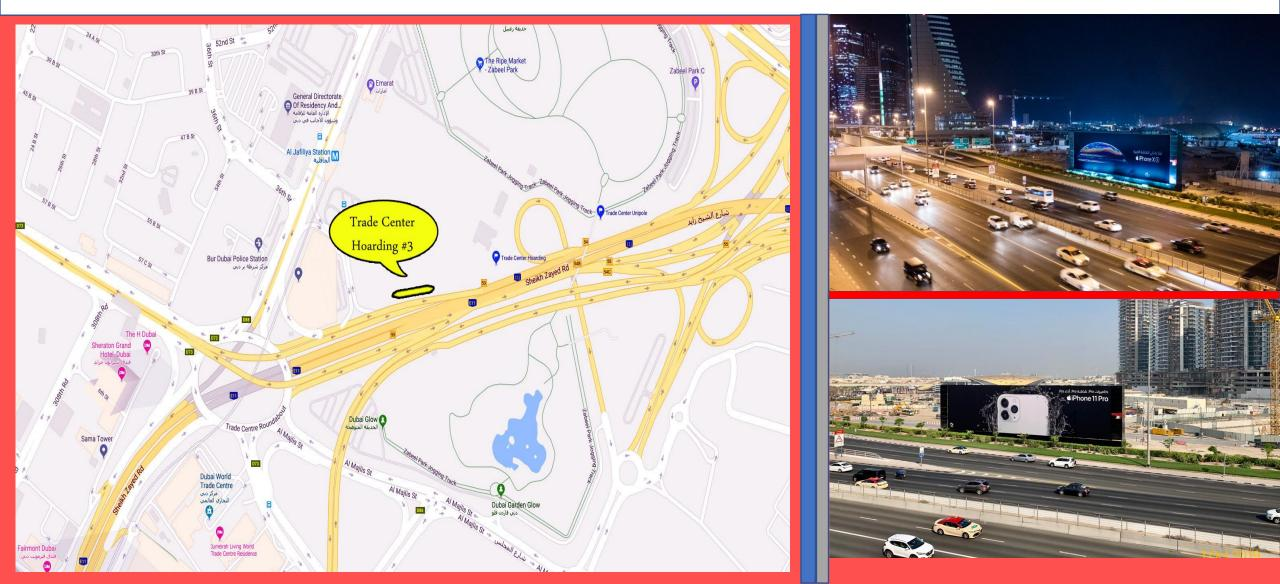
TRAFFIC COUNT 500,000 – 550,000 per day

LOCATION Sheikh Zayed Road

LANDMARK Along Sheikh Zayer Road near Trade Center Roundabout, Etisalat Headquarters, World Trade Center and Al Jafiliya Metro Station opposite Zabeel Park

TRADE CENTER HOARDING #3 Location Map & Other Photos







HOARDING OPPO. CITY WALK Opposite City Walk Mall, Al Safa Street



TYPE Frontlit Hoarding

MEDIA SIZE 125m x 14m

TRAFFIC COUNT 300,000 – 400,000 per day

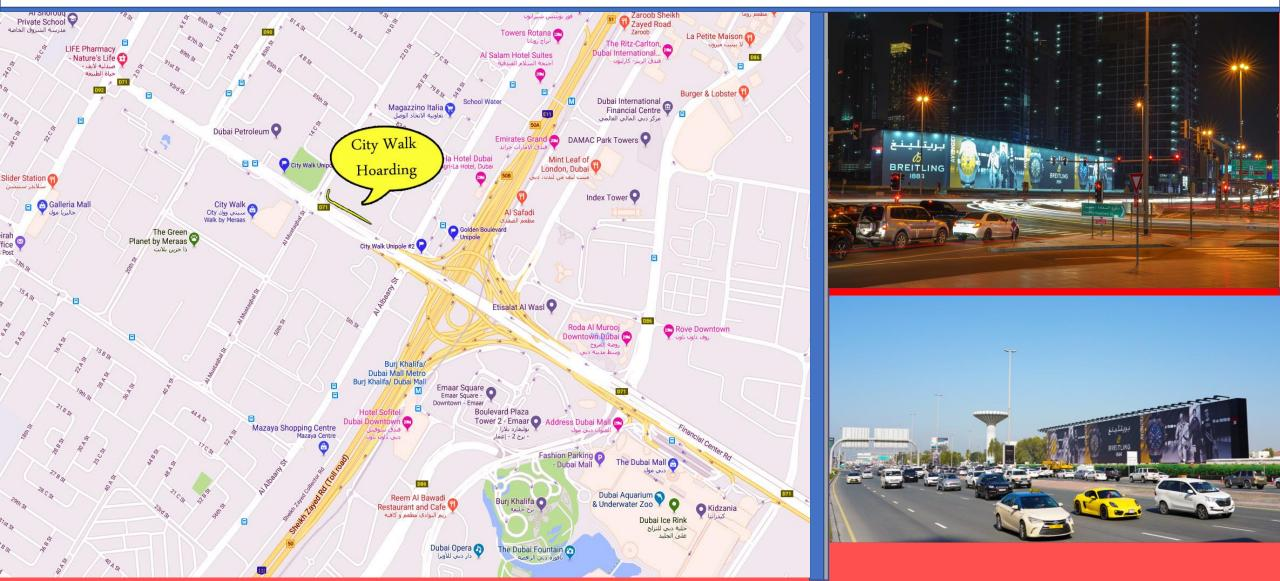
LOCATION City walk

LANDMARK

Opposite City walk Mall, Safa street, next Al Khazzan Park, Coca cola arena

CITY WALK HOARDING Location Map & Other Photos







SHEIKH ZAYED ROAD HOARDING

Opposite BMW Showroom, Sheikh Zayed Road



TYPE Frontlit Hoarding

MEDIA SIZE 50 meters x 14 meters

TRAFFIC COUNT 500,000 – 550,000 per day

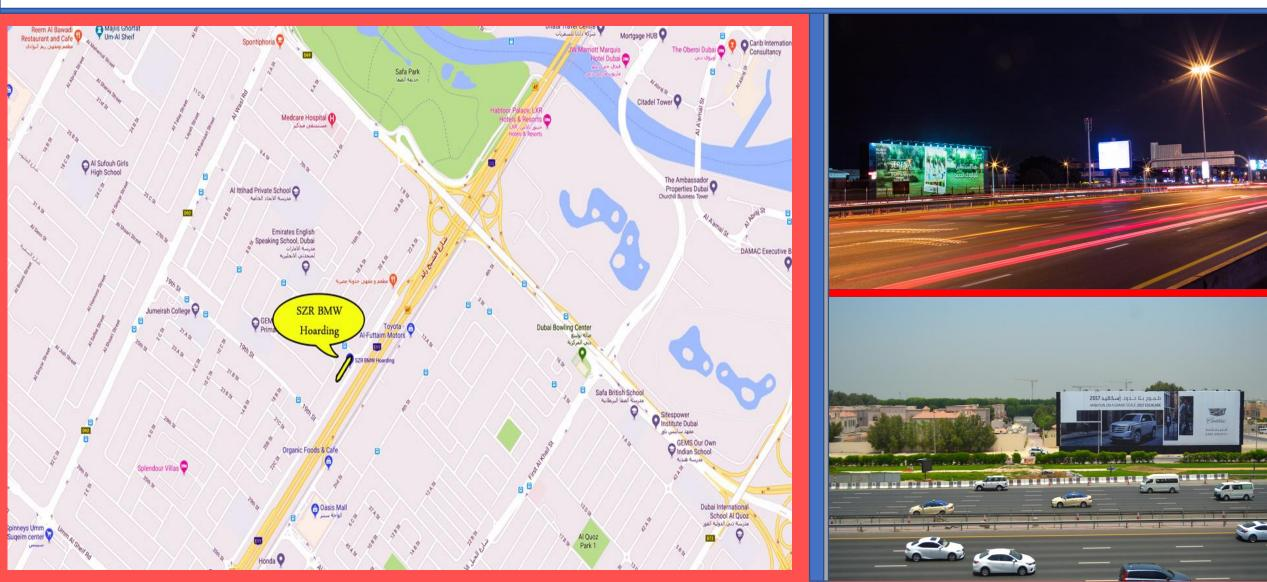
LOCATION Sheikh Zayed Road

LANDMARK

Along Sheikh Zayed Road near Noor Metro Station, Manara Municipality, Medcare and Dubai Canal opposite AGMC/BMW & Toyota Showroom

SHEIKH ZAYED HOARDING OPP. BMW SHOWROOM Location Map & Other Photos







SHEIKH ZAYED ROAD HOARDING (Opposite Oasis Mall)



TYPE Frontlit Hoarding

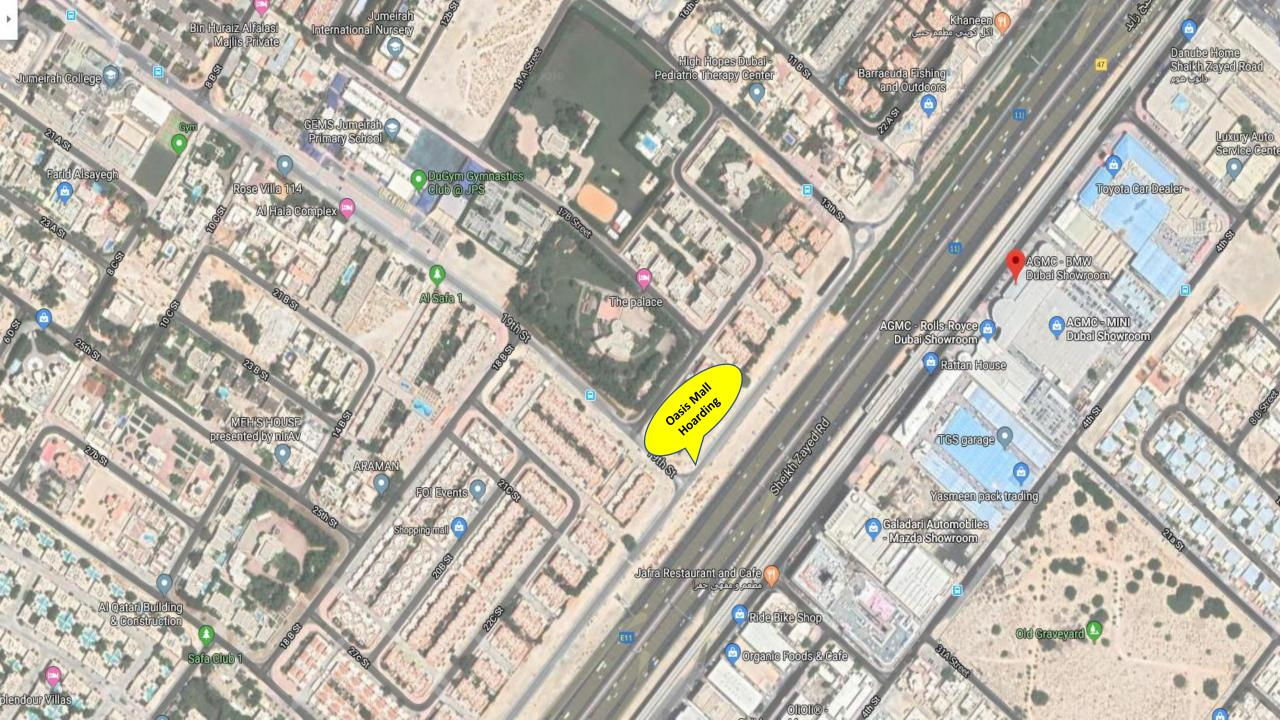
MEDIA SIZE 45 meters x 15 meters

TRAFFIC COUNT 500,000 – 550,000 per day

LOCATION Sheikh Zayed Road

LANDMARK

Along Sheikh Zayed Road, Oppo. Oasis Mall, before English college





SHEIKH ZAYED ROAD HOARDING

Opposite Audi Showroom, Sheikh Zayed Road



TYPE Frontlit Hoarding

MEDIA SIZE 45 meters x 14 meters

TRAFFIC COUNT 500,000 – 550,000 per day

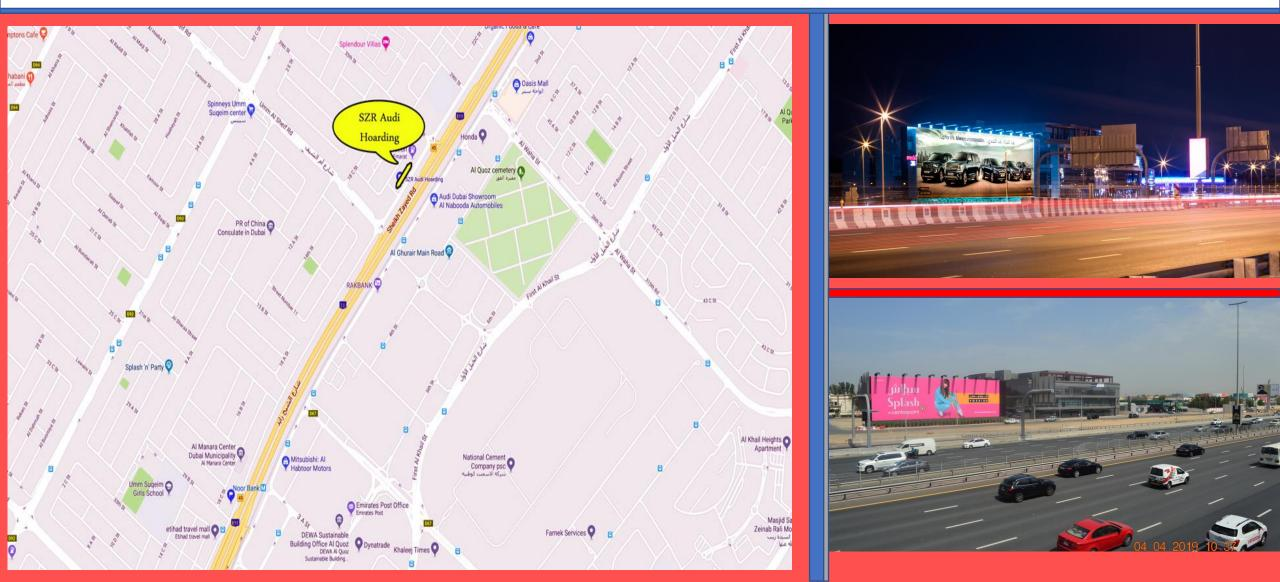
LOCATION Sheikh Zayed Road

LANDMARK

Along Sheikh Zayed Road near Noor Metro Station, Manara Municipality, Medcare and Dubai Canal opposite Audi Showroom

SHEIKH ZAYED HOARDING OPP. AUDI SHOWROOM Location Map & Other Photos







Site next to Maserati showroom (Opposite al Tayer Motors)



TYPE Back lit Hoarding

MEDIA SIZE 50 meters x 12 meters

TRAFFIC COUNT

500,000 – 550,000 per day

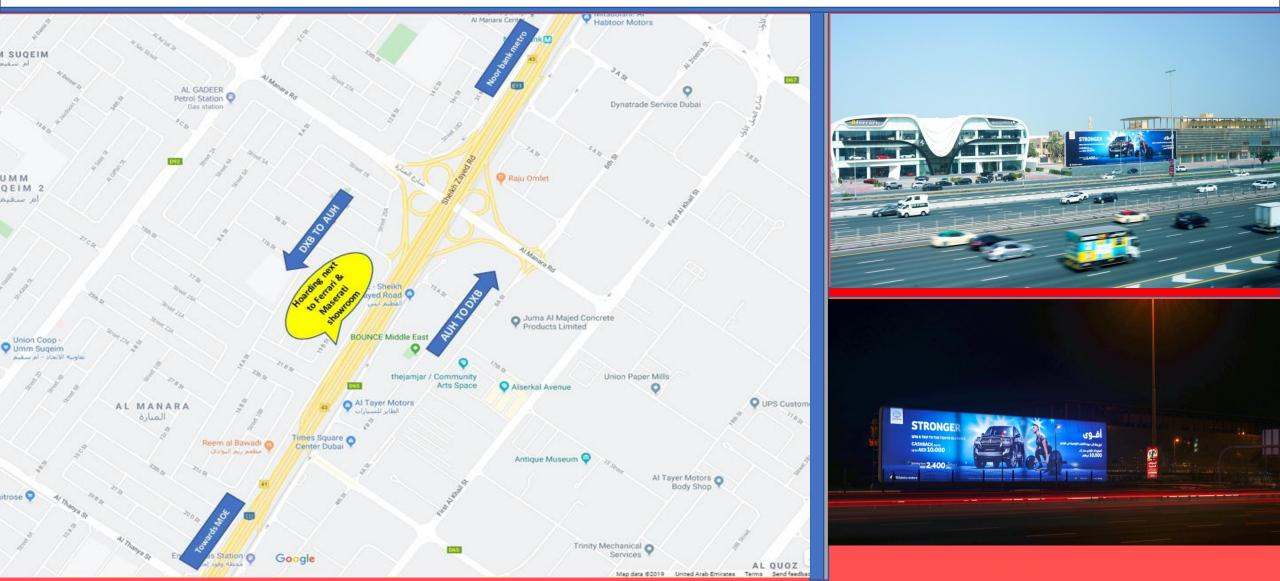
LOCATION Sheikh Zayed Road

LANDMARK

Along Sheikh Zayed Road, next to Maserati showroom, Opposite times square center and Al Tayer motors, before Mall of Emirates

SITE NEXT TO MASERATI SHOWROOM Location Map & Other Photos







MANARA HOARDING

Beside Noor Bank Metro Station Sheikh Zayed Road



TYPE Frontlit Hoarding

MEDIA SIZE 55 meters x 14 meters

TRAFFIC COUNT 500,000 – 550,000 per day

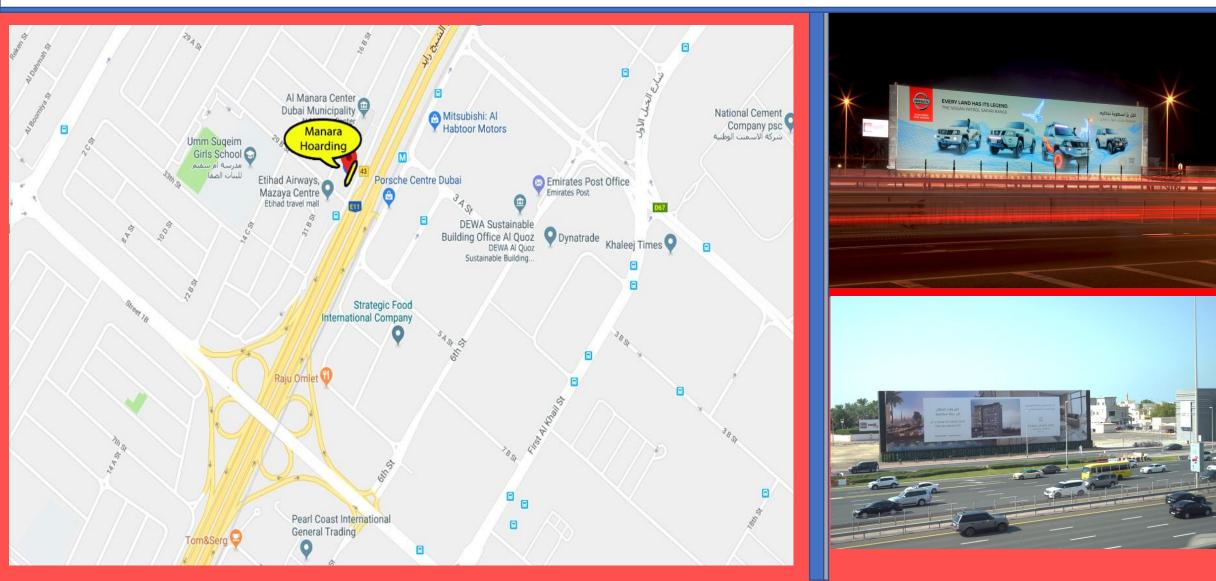
LOCATION Sheikh Zayed Road

LANDMARK

Along Sheikh Zayed Road near Noor Metro Station, Manara Municipality Opposite Mitsubishi Showroom

MANARA HOARDING Location Map & Other Photos







METROPOLITAN HOARDING

near Metropolitan Hotel Sheikh Zayed Road



TYPE Frontlit Hoarding

MEDIA SIZE 75 meters x 14 meters

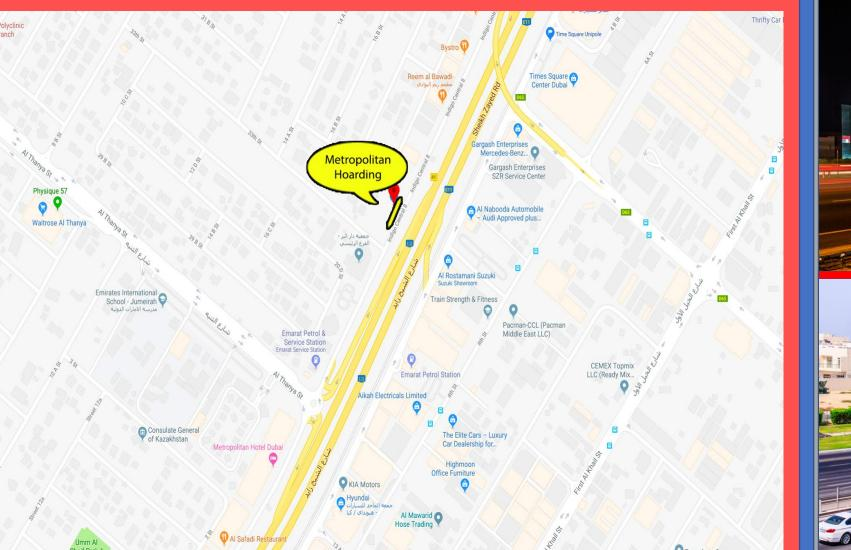
<u>TRAFFIC COUNT</u> 500,000 – 550,000 per day

LOCATION Sheikh Zayed Road

LANDMARK Along Sheikh Zayed Road near Manara exit, Metropolitan Hotel, Mall of Emirates and Time Square opposite Al Quoz Industrial Area

METROPOLITAN HOARDING Location Map & Other Photos









DUBAI INTERNET CITY HOARDING #1

Opposite Onyx Towers Dubai, Sheikh Zayed Road



TYPE Frontlit Hoarding

MEDIA SIZE 55 meters x 14 meters

TRAFFIC COUNT 500,000 – 550,000 per day

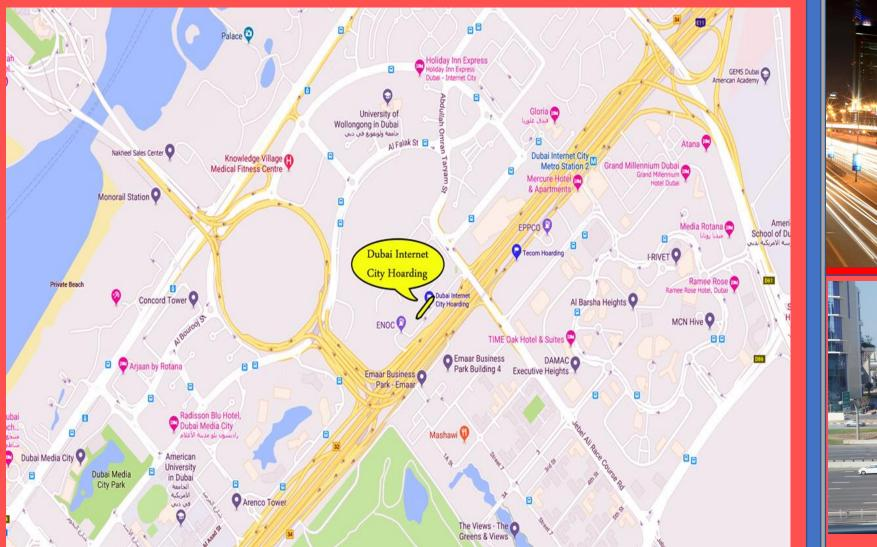
LOCATION Sheikh Zayed Road

LANDMARK

Along Sheikh Zayed Road near Media City Petrol Station, Knowledge Village, and Dubai Internet City opposite The Greens Community

DUBAI INTERNET CITY HOARDING #1 Location Map & Other Photos











DUBAI INTERNET CITY HOARDING #2

Opposite Knowledge Village Dubai, Sheikh Zayed Road



TYPE Frontlit Hoarding

MEDIA SIZE 55 meters x 14 meters

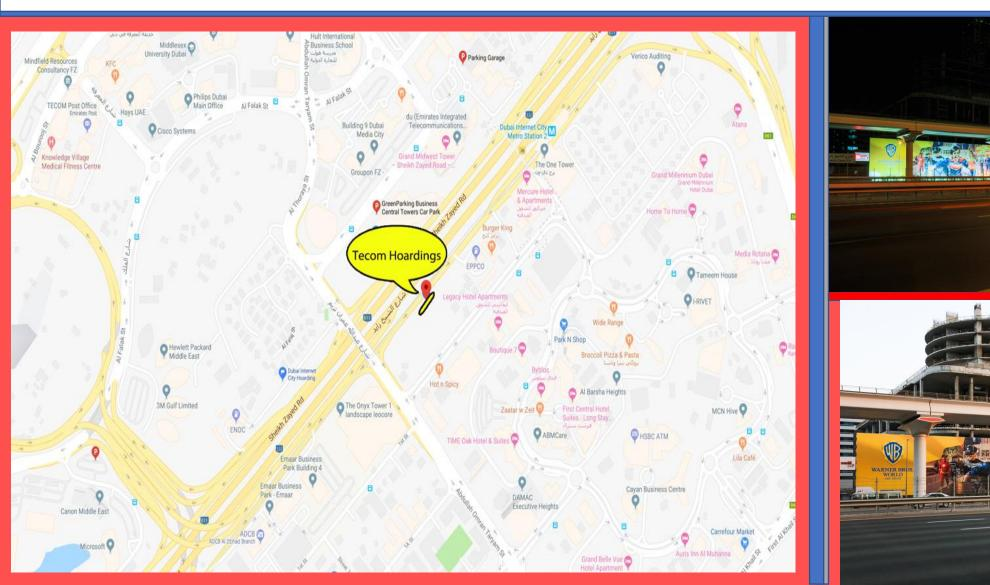
TRAFFIC COUNT 500,000 – 550,000 per day

LOCATION Sheikh Zayed Road

LANDMARK Along Sheikh Zayed Road near Dubai Internet City Metro Station, Mercure Hotel, The Green Community, Knowledge Village and Barsha Heights

DUBAI INTERNET CITY HOARDING #2 Location Map & Other Photos







AMERICAN UNIVERSITY HOARDINGS Next to American University Dubai Sheikh Zayed Road



TYPE Frontlit Hoarding

MEDIA SIZE 175 meters x 16 meters

TRAFFIC COUNT 500,000 – 550,000 per day

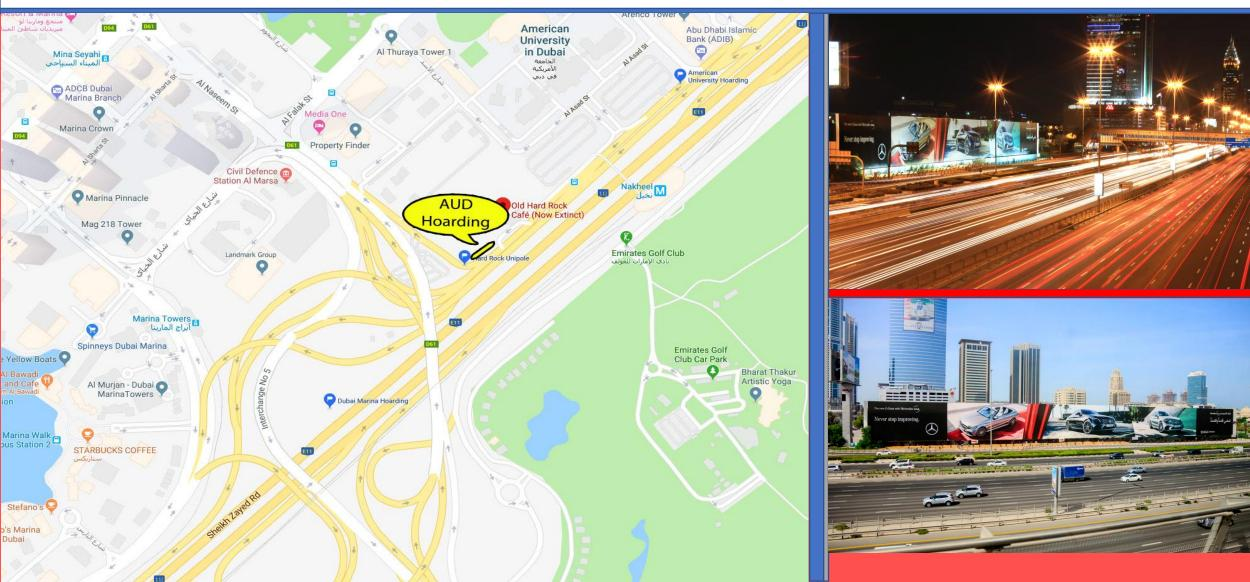
LOCATION Sheikh Zayed Road

LANDMARK

Along Sheikh Zayed Road near American University Dubai and Dubai Media City Opposite Emirates Golf Club and Jumeirah Lakes Towers towards Dubai Marina & JBR

AMERICAN UNIVERSITY HOARDINGS Location Map & Other Photos







AL KHAIL ROAD HOARDING Before Dubai Mall exit from Dubai Festival City

OUTDOOR MEDIA SPECIALISTS

<u>TYPE</u> Frontlit Hoarding

VISUAL SIZE 50m x 10m

<u>TRAFFIC COUNT</u> 400,000 – 450,000 per day

LOCATION Al Khail Road

LANDMARK Dubai Festival City towards Dubai Mall, before the exit of Dubai Mall

Arabian Park Hotel & C 092 Park Hotel Apartme 49th s Zabeel Stadium 🥐 Jumeira AL SATWA Nad Al Sheba Saccalaureate School . Luci us السطوة Horse Course الحمر تميرا للبكالوريا C Emirates Towers ZA'ABEEL 061 0 زعبيل 073 أبراج الأمارات Emirates Towers Arab Experts O محطة المترو أبراج الإمارات AL JADDAF Engineering... الحداف 016 BUR DUBAI Zuma 🕜 072 heraton Sheikh Zayed. 😜 Jubaili Bros 🥥 مطعم روما ىر دىنى Al Jaddaf Dry Docks 🔍 Marriott Hote Zabeel Palace Al Jaddat, Dubai 🗢 Dubai International Financial Centre Dubai Equine Hospital Iniden Boulevard 0 Dubai Petroleum 🔾 مركز دبق المالق العالمي مستشغم دني للحبول Swiss International 073 Scientific School in... City Walk Unipole #1 Farzi Cafe 👩 DIFC E66 0 فارزي كافيه ZA'ABEEL 2 City Walk by Meraas 🗿 071 زعبيل ٢ he Green y Meraas 💝 City Walk Unipole #2 오 Al Khail Hoarding Dubai Creek Rove Downtown Dubal Creek Harbour O Sales Pavilion - Emaar Des P The Cove - Dub Creek Harbour 0 Emaar Square, Building 2 🕒 Address Dubai Mal Mazaya Shopping Centre he Dubai Mall 🙆 Lagoon Hide (Ras Al Khor Wildlife sanctuary) Emaar Site offices - DCH 😡 0.65 Burj Khalifa 👩 071 O Dubai Ice Rink 072 DOWNTOWN 016 Millennium BEAST FESTIVAL Burj Park DUBAI Central Downtown 荣 Deals on Wheels Ras Al Khor Flamingo by Emaan اسط مدينه ويع O Hide Viewing Area Hoarding ديفة البرح Abyan YT 🔘 Emarat Abu Kadra منطقه مشاهده Windsor Manor Petrol Station 🔾 طبور فلامتعو Ras al Khor YANSOON Business Ba يطة وقود أمار Wildlife Sanctuary The Kana Cafe 👩 DUBAI DESIGN Bay Avenue 🔾 DISTRICT 086 Vision Towe وحديقة عامة Park The Espresso Lab 💡 071 SOUTH RIDGE Carib International Consultancy Ras al khor bird watching 🤤 Hotel Dubai BAY SQUARE **Crystal Gallery** مركز تمام لفحص Marasi D BUSINESS BAY Aladdin Container شارع رأس الخور الحليج التحاري Company Al Mashrabia 0 Furniture Industries The Ambassade 072 DAC AL VHOD

Dubai Police

Club Stadium

AL KHAIL HOARDING Location Map

TRADE CENTRE

C Exhibitions Gate

ZA'ABEEL '

زعبيل ١





AL KHAIL ROAD HOARDING 2 Before Dubai Mall exit



TYPE Frontlit Hoarding

VISUAL SIZE 50m x 12m

<u>TRAFFIC COUNT</u> 400,000 – 450,000 per day

LOCATION Al Khail Road

LANDMARK Dubai Festival City towards Dubai Mall, before the exit of Dubai Mall

AL KHAIL HOARDING 2 Location Map





例 () 1 1 1 1 1



GARHOUD BRIDGE HOARDING

Located before Al Garhoud Bridge towards Dubai International Airport



TYPE Frontlit Hoarding

VISUAL SIZE 50m x 15m

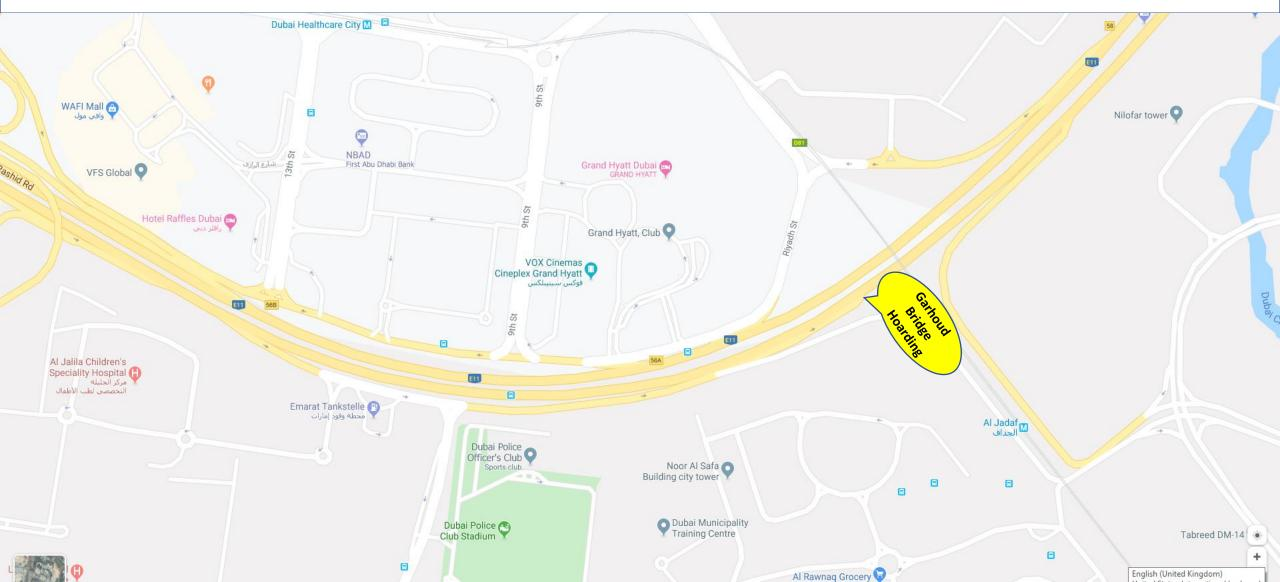
<u>TRAFFIC COUNT</u> 400,000 – 450,000 per day

LOCATION Sheikh Rashid Road

LANDMARKS Dubai International Airport, Al Jaddaf Metro station, Grand Hyatt, Dubai Police Officer's Club

GARHOUD HOARDING Location Map







JEBEL ALI HOARDINGS #1 to #4 Next to Jafza Gate #4 Exit, towards Expo 2020 exit, Sheikh Zayed Road



TYPE Frontlit Hoarding

MEDIA SIZE 200 meters x 17 meters

TRAFFIC COUNT 300,000 – 400,000 per day

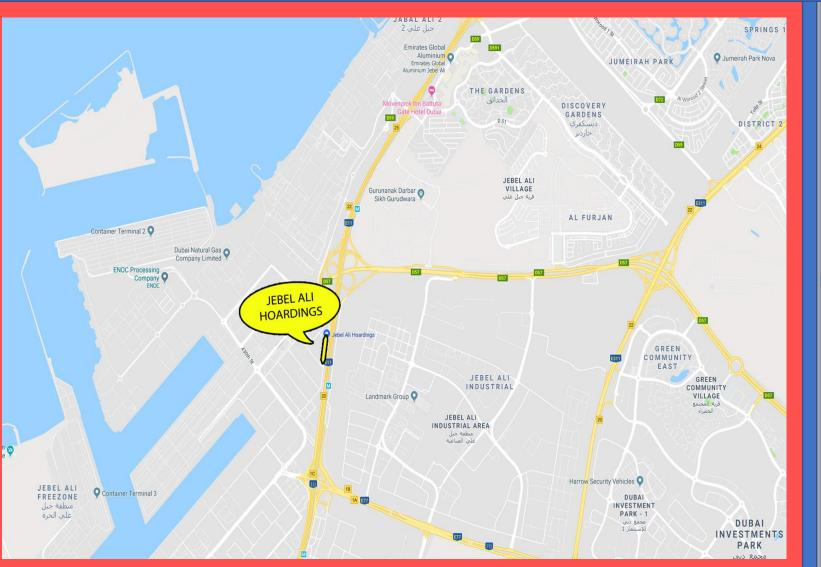
LOCATION Sheikh Zayed Road

LANDMARK

Along Sheikh Zayed Road infront of Jebel Ali Freezone near Danube Metro Station, Jafza Gate#4 and IBN Batuta Mall opposite Jebel Ali Industrial Area

JEBEL ALI HOARDINGS #1 to #4 Location Map & Other Photos









JEBEL ALI HOARDINGS #5 to #8 Next to Jafza Gate #4 Exit, towards Expo 2020 exit, Sheikh Zayed Road



TYPE Frontlit Hoarding

MEDIA SIZE 200 meters x 17 meters

TRAFFIC COUNT 300,000 – 400,000 per day

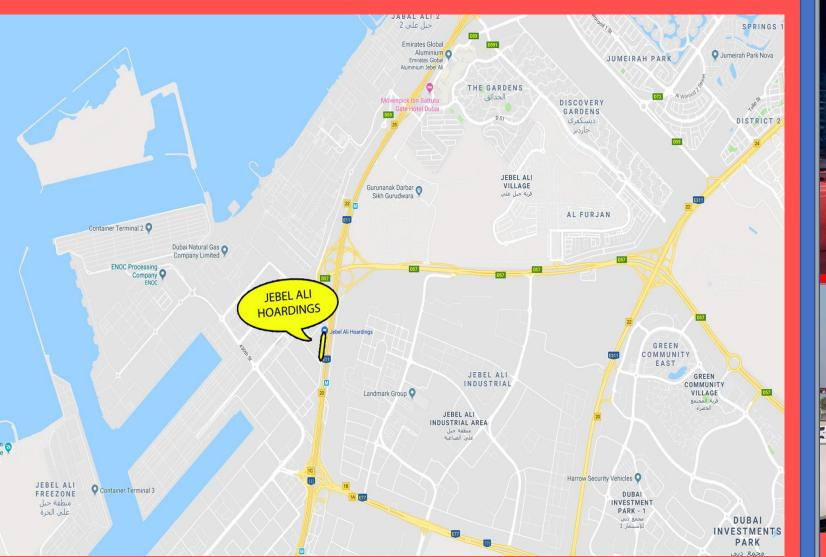
LOCATION Sheikh Zayed Road

LANDMARK

Along Sheikh Zayed Road infront of Jebel Ali Freezone near Danube Metro Station, Jafza Gate#4 and IBN Batuta Mall opposite Jebel Ali Industrial Area

JEBEL ALI HOARDINGS #5 to #8 Location Map & Other Photos











PORT RASHID HOARDINGS

Towards Shindagha Tunnel and close to Deira Gold Souk, Old Dubai



TYPE Frontlit Hoarding

MEDIA SIZE 65 meters x 12 meters

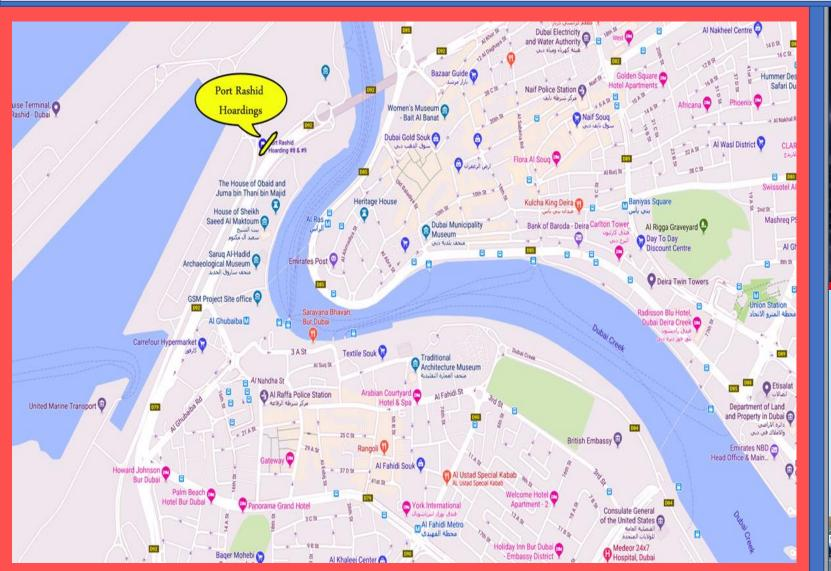
TRAFFIC COUNT 180,000 – 200,000 per day

LOCATION Bur Dubai

LANDMARK Infront of Port Rashid / Mina Area, before Shindagha Tunnel, opposite Al Ghubaiba Carrefour towards Deira Gold Souq

PORT RASHID HOARDINGS Location Map & Other Photos









UNIPOLES





MAKTOUM BRIDGE UNIPOLE Towards Clock Tower Deira



TYPE Backlit Unipole

MEDIA SIZE 16 meters x 10 meters

TRAFFIC COUNT 250,000 – 300,000 per day

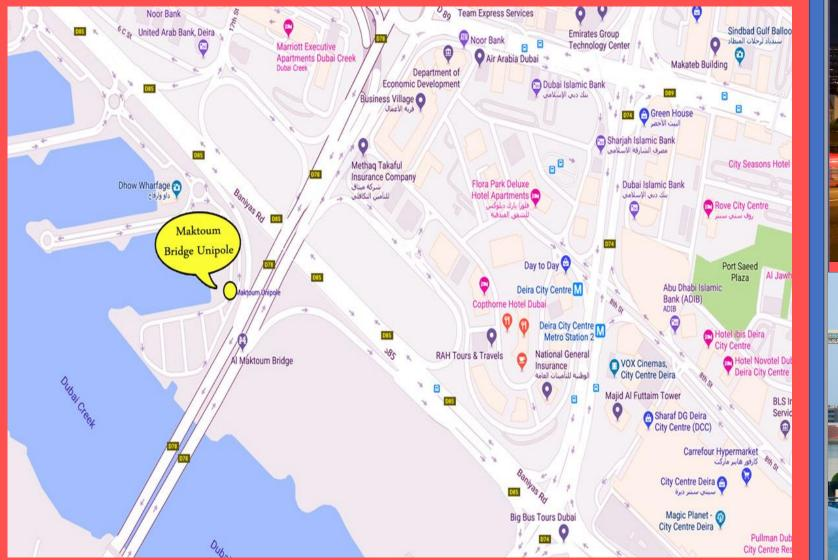
LOCATION Al Maktoum Bridge

LANDMARK

Along Maktoum Bridge and Dubai Port area near Deira Cloak tower and Deira City Centre, Dubai Municipality and Land Department

MAKTOUM BRIDGE UNIPOLE Location Map & Other Photos











GARHOUD BRIDGE UNIPOLE #1

Towards Dubai International Airport Terminals, Al Garhoud



TYPE Backlit Unipole

MEDIA SIZE 16 meters x 10 meters

TRAFFIC COUNT 250,000 – 300,000 per day

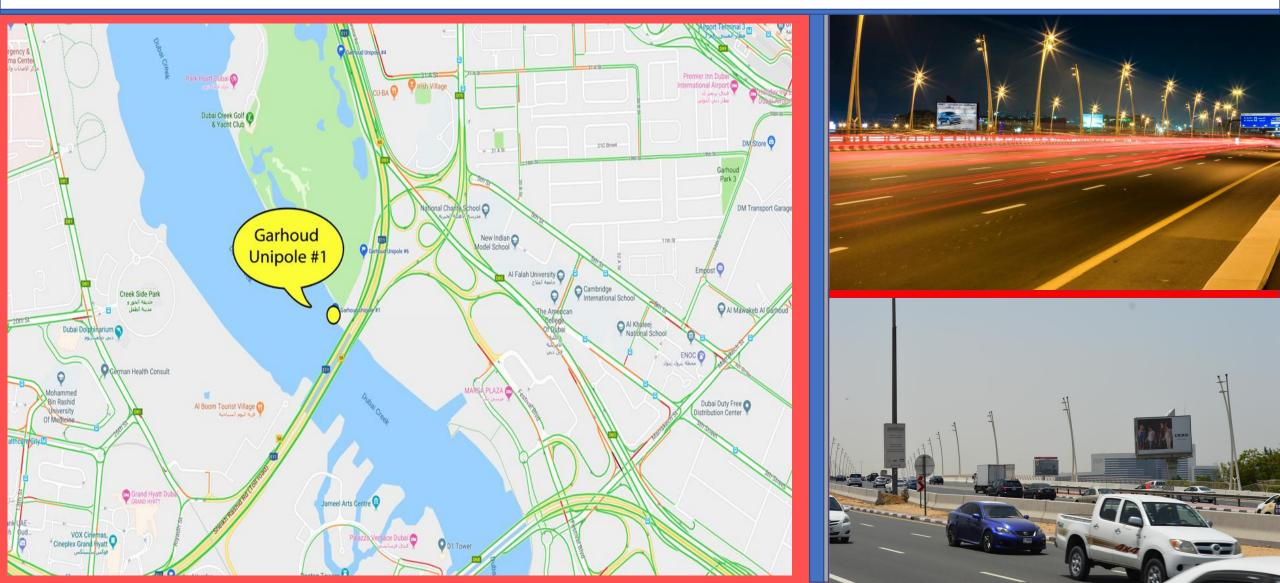
LOCATION Al Garhoud Bridge


LANDMARK

Beside Al Garhoud Bridge near Emirates Aviation Institution, and Dubai Golf Creek Club opposite Creek Park and Al Boom Tourist Village

GARHOUD BRIDGE UNIPOLE #1 Location Map & Other Photos







GARHOUD BRIDGE UNIPOLE #2 (Near Emirates Aviation College)



TYPE Backlit Unipole

MEDIA SIZE 16 meters x 8 meters

TRAFFIC COUNT 250,000 – 300,000 per day

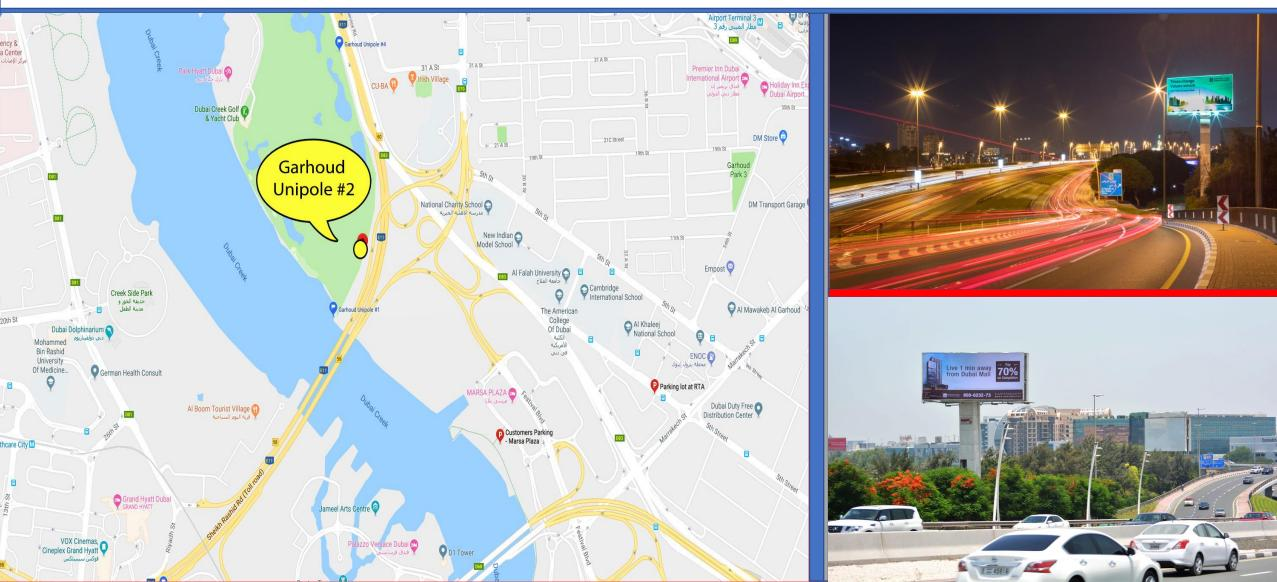
LOCATION Al Garhoud Bridge

LANDMARK

Beside Al Garhoud Bridge near Emirates Aviation Institution, and Dubai Golf Creek Club opposite Creek Park and Al Boom Tourist Village

GARHOUD BRIDGE UNIPOLE #2 Location Map & Other Photos







GARHOUD BRIDGE UNIPOLE #3 Near Deira City Centre, Opposite Jumeirah Creek Hotel



TYPE Backlit Unipole

MEDIA SIZE 16 meters x 10 meters

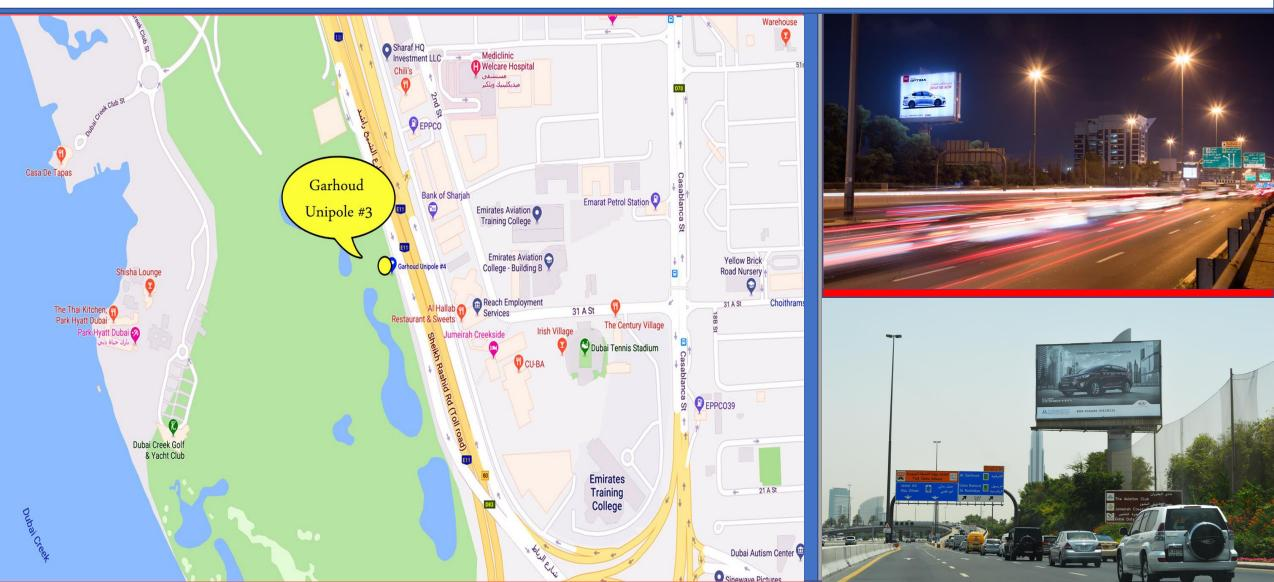
TRAFFIC COUNT 250,000 – 300,000 per day

LOCATION Al Garhoud Bridge

LANDMARK Near Deira City Center, Emirates Aviation Institution, and Dubai Golf Creek Club

GARHOUD BRIDGE UNIPOLE #3 Location Map & Other Photos







GARHOUD UNIPOLE #4 Near Deira City Centre



TYPE Backlit Unipole

MEDIA SIZE 16 meters x 10 meters

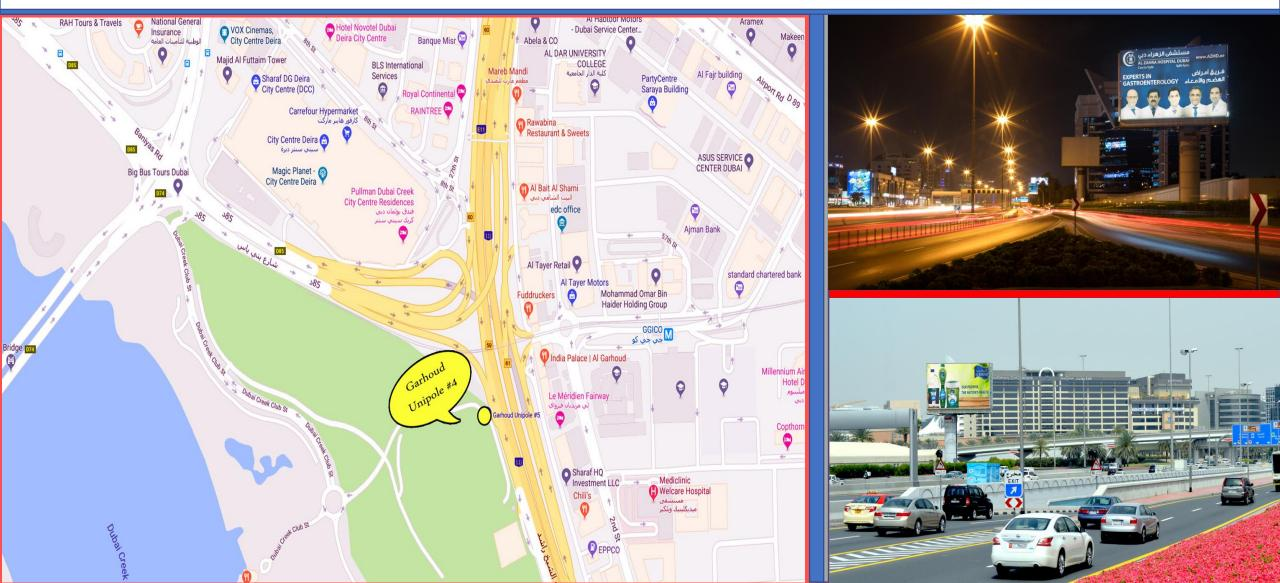
TRAFFIC COUNT 250,000 – 300,000 per day

LOCATION Al Garhoud Bridge

LANDMARK Near Deira City Center, Emirates Aviation Institution, and Dubai Golf Creek Club

GARHOUD BRIDGE UNIPOLE #4 Location Map & Other Photos







TRADE CENTER UNIPOLE Near Dubai Frame, Sheikh Zayed Road



TYPE Backlit Unipole

MEDIA SIZE 18 meters x 10 meters

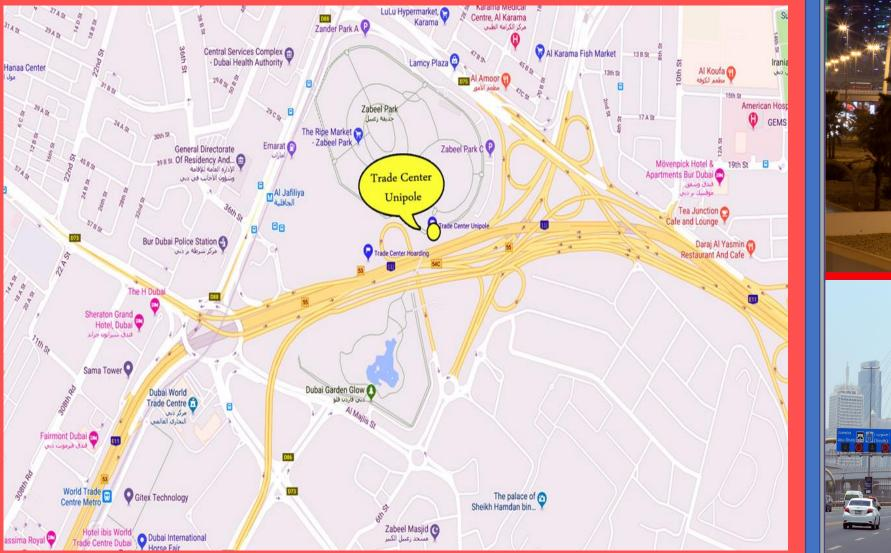
TRAFFIC COUNT 500,000 – 550,000 per day

LOCATION Sheikh Zayed Road


LANDMARK Along Sheikh Zayed Road near Trade Centre Roundabout, Al Jafiliya Metro Station, Zabeel Park, The Frame, and Dubai Immigration Department

TRADE CENTER UNIPOLE Location Map & Other Photos









GOLDEN BOULEVARD UNIPOLE

Towards Dubai Mall Exit & Financial Centre exit, Sheikh Zayed Road



TYPE Backlit Unipole

MEDIA SIZE 16 meters x 8 meters

TRAFFIC COUNT 500,000 – 550,000 per day

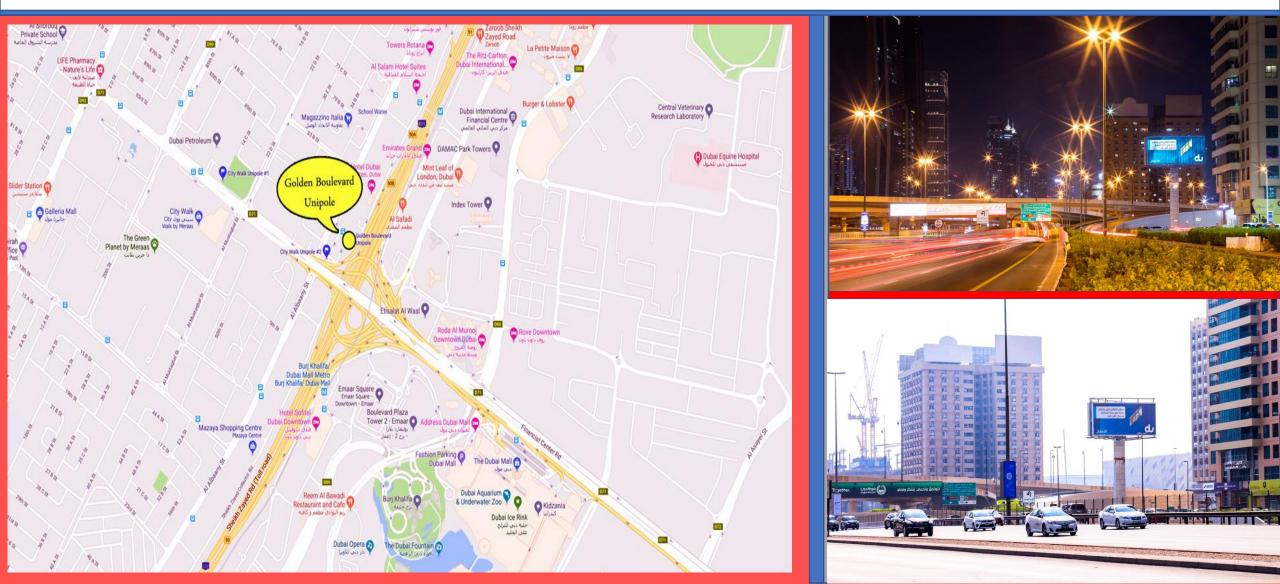
LOCATION Sheikh Zayed Road

LANDMARK

Along Sheikh Zayed Road First Interchange near Shangrila Hotel near City Walk Area opposite Dusit Thani Hotel and Dubai Mall

GOLDEN BOULEVARD UNIPOLE Location Map & Other Photos







CITY WALK UNIPOLE #1 Opposite City Walk Mall, Al Safa Street



TYPE Backlit Unipole

MEDIA SIZE 12 meters x 8 meters

TRAFFIC COUNT 300,000 – 400,000 per day

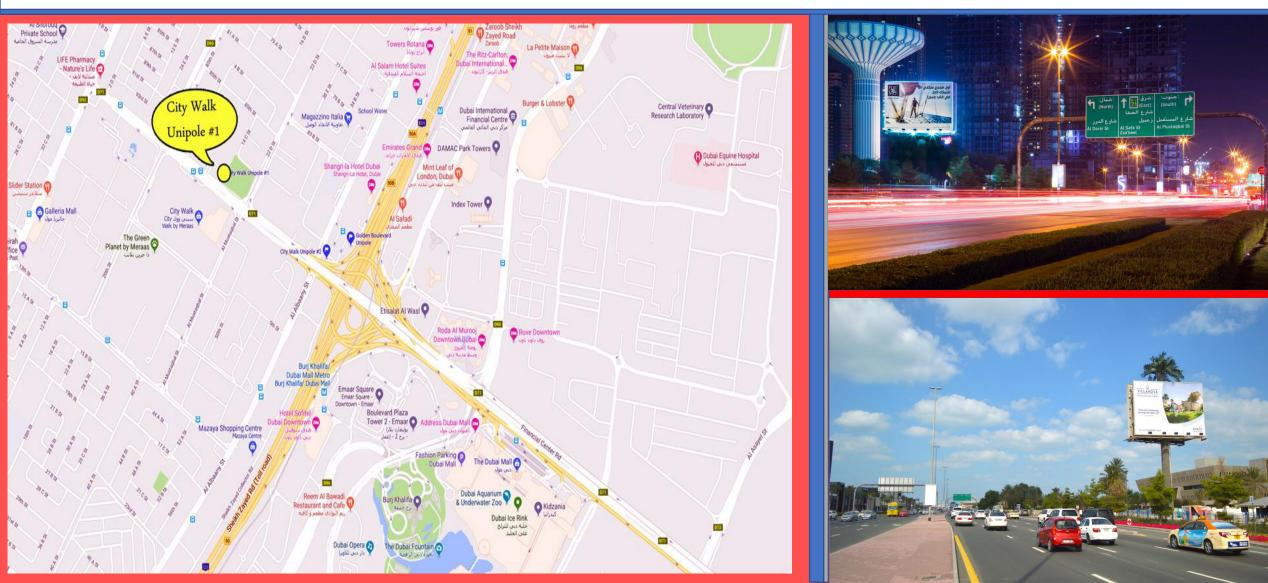
LOCATION City Walk Area

LANDMARK

Infront of Khazan Park along Al Safa Road opposite City Walk Area near Sheikh Zayed Road First Interchange across Dubai Mall

CITY WALK UNIPOLE #1 Location Map & Other Photos







CITY WALK UNIPOLE #2 Towards The Dubai Mall & Burj Khalifa, Al Safa Street



TYPE Backlit Unipole

MEDIA SIZE 16 meters x 8 meters

TRAFFIC COUNT 300,000 – 400,000 per day

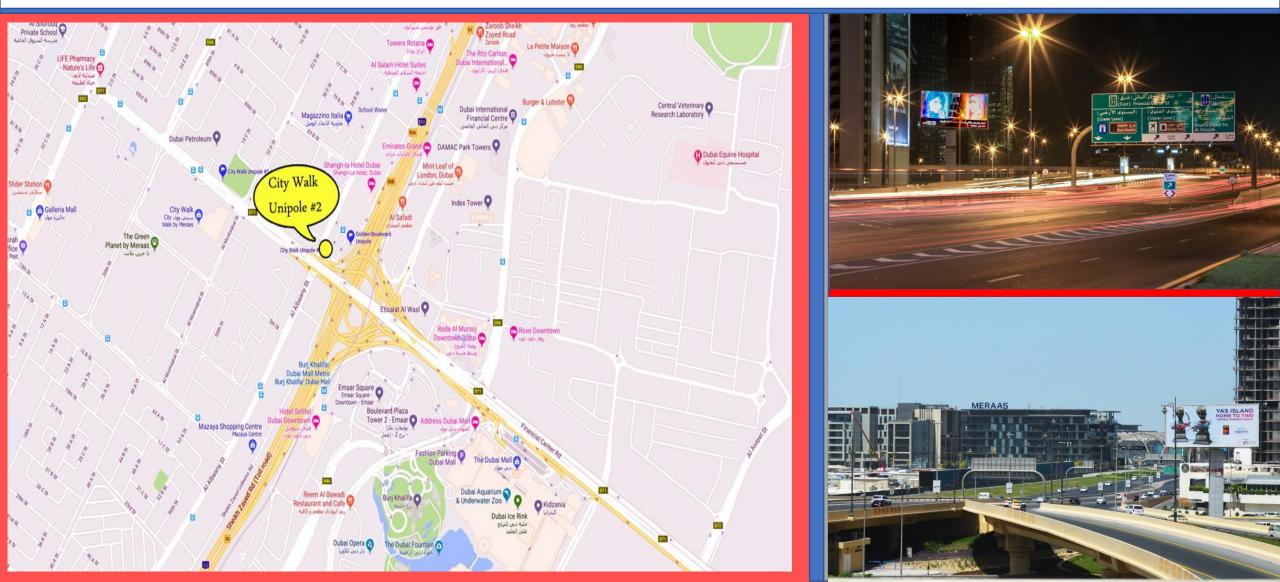
LOCATION City Walk Area

LANDMARK

Along Al Safa Road opposite City Walk Area near Sheikh Zayed Road First Interchange across Dubai Mall and Burj Khalifa

CITY WALK UNIPOLE #2 Location Map & Other Photos







TIME SQUARE UNIPOLE

Near Al Tayer Motors Showroom, Sheikh Zayed Road



TYPE Backlit Unipole

MEDIA SIZE 16 meters x 8 meters

TRAFFIC COUNT 500,000 – 550,000 per day

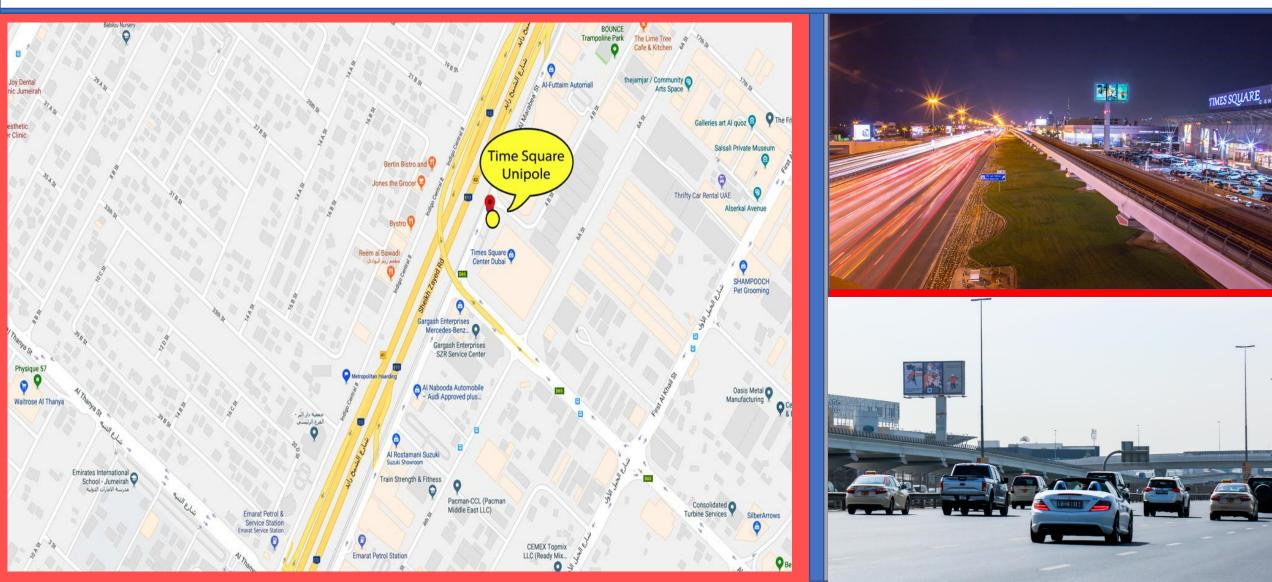
LOCATION Sheikh Zayed Road

LANDMARK

Infront of Time Square Mall before Manara Exit near Al Quoz Industrial Area and Mall of the Emirates besides Al Tayer Motors

TIME SQUARE UNIPOLE Location Map & Other Photos







AMERICAN UNIVERSITY UNIPOLE

Next to American University Dubai, Media City exit Sheikh Zayed Road



TYPE Backlit Unipole

MEDIA SIZE 18 meters x 10 meters

TRAFFIC COUNT 400,000 – 500,000 per day

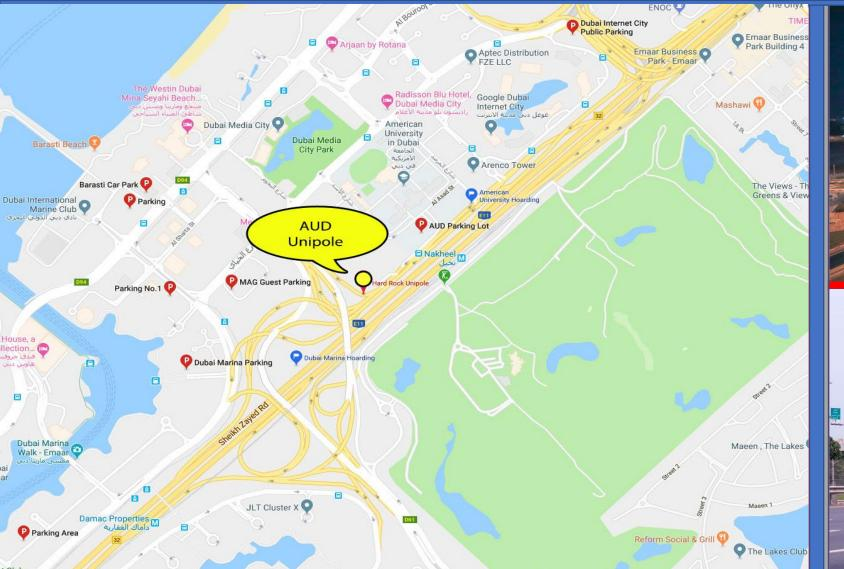
LOCATION Sheikh Zayed Road

LANDMARK

Along Sheikh Zayed Road near American University Dubai and Dubai Media City Opposite Emirates Golf Club and Jumeirah Lakes Towers towards Dubai Marina & JBR

AMERICAN UNIVERSITY UNIPOLE Location Map & Other Photos









Mirdiff Unipole #3 Mushaisna area, Sheikh Mohammed Bin Zayed Road



TYPE Backlit Unipole

MEDIA SIZE 14 meters x 7 meters

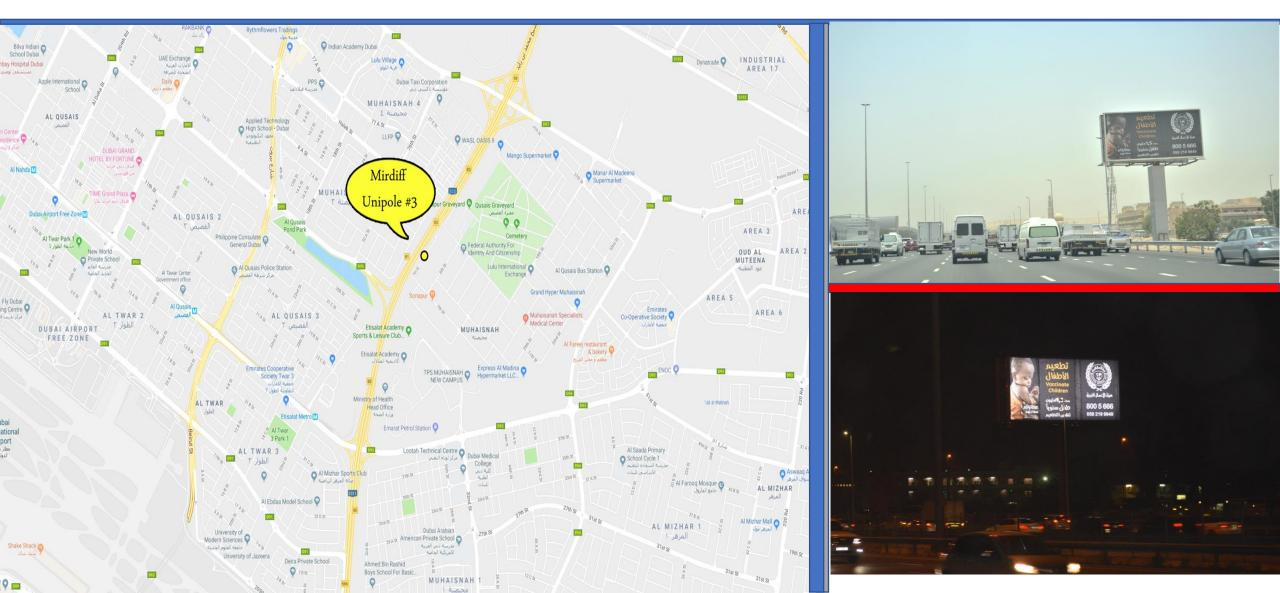
<u>TRAFFIC COUNT</u> 350,000 – 450,000 per day

LOCATION Mirdiff Road

LANDMARK

After Mirdiff city centre towards Sharjah, Ajman & Ras Al Khaimah, near Etisalat Academy along Muhaisna area

MIRDIFF #3, SMBZ Location Map & Other Photos







CONTACT

Let Media 24-7 help you achieve your vision. We are a young and dynamic media company that specialized in outdoor media space leasing and outdoor brand production.

Onyx Tower 1, Office #612 The Greens Community P.O. Box 334203 Dubai UAE

Smitta Ozha VP Sales and Marketing Email: smittaozha@media247dubai.com Mobile: +971 56 979 7111 Website: www.media247dubai.com

